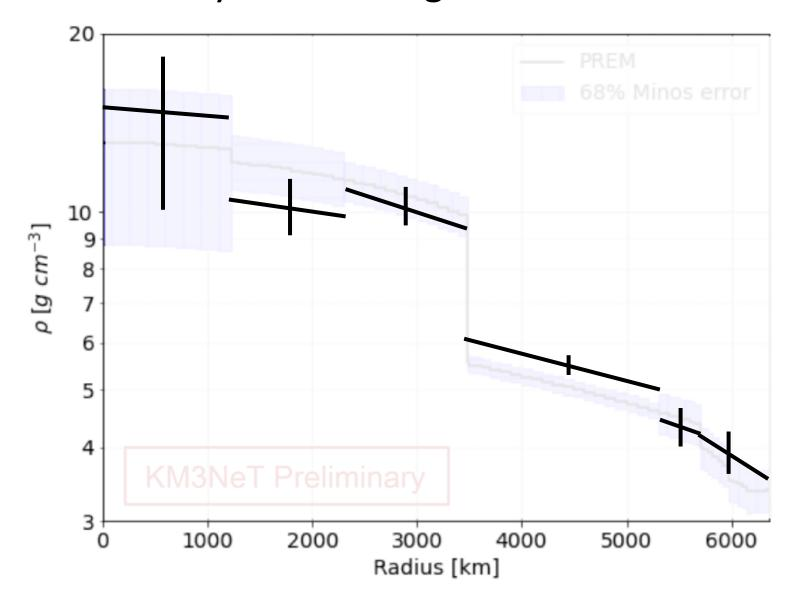
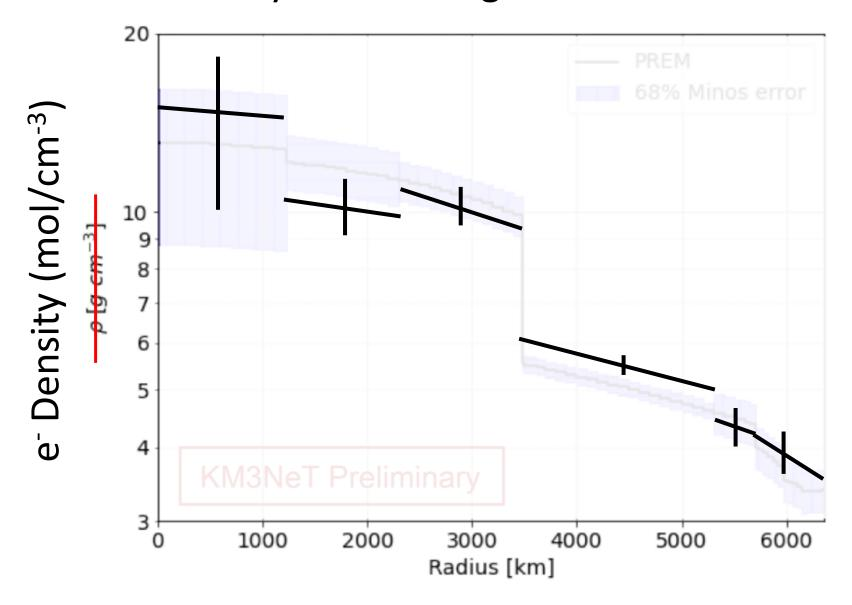
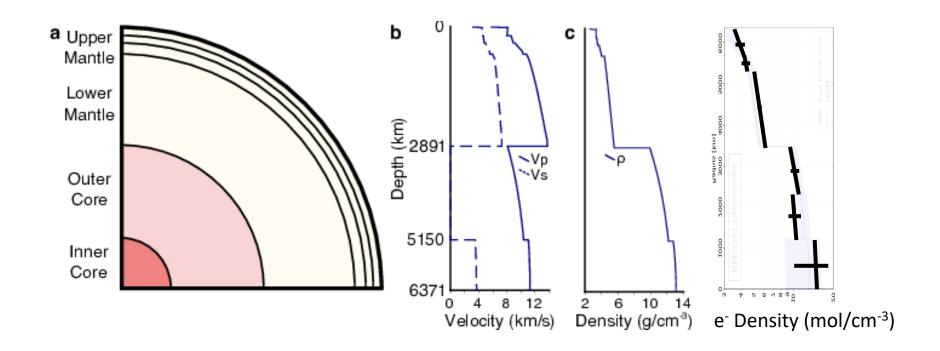


See Veronique Van Elewyck's talk later today for details







How would we go about combining this into an improved Earth model?

Personal Question: How are the usual 3 curves combined anyway?